




# EXHIBIT



## LEGEND

-  Subject Parcel
-  Area of Dedication
-  Right-of-Way

## RANCHO DRIVE CAPACITY IMPROVEMENTS

PARCEL NO: 139-29-801-006

OWNER: City of Las Vegas

SECTION, TOWNSHIP, RANGE: SECTION 29, T. 20 S., R 61 E.

AREA OF SUBJECT PARCEL(S): 2.61 total acres +/-

AREA OF DEDICATION: 861 total sf +/-



Date: 6/28/2021